


1. PAINT THE YELLOW
CENTERLINE ALONG THE
STATE PARK ROAD
ENTRANCE.
2. PAINT WHITE STOP LINE
AT THE INTERSECTION
OF STATE PARK ROAD
AND OCEAN BLVD.

| 11 | PROECT NO. |
|---------------------|------------|
| SEACH PARKING SPACE | |
| SEACH AND | |

HAMPTON BI NUMBERING






NOTEC:

1. PAINT ALL EXISTING
PARKING SPACES,
NUMBERING,
CROSSWALKS, NO
PARKING AREAS, ONE
WAY DIRECTIONAL
ARROWS, STOP LINES
AND ANY OTHER
PREVIOUSLY PAINTED
MARKINGS WITHING THE
CENTRAL PARKING AREA
AND THE PARALLEL
PARKING SPACES ALONG
THE EAST SIDE OF
ROUTE 1A NORTH,
OCEAN BLVD. AND HEAD
IN PARKING AT
HAVERHILL AVE.

| HAMPION BEACH PARKING SPACE | Į |
|-----------------------------|----------------------|
| NUMBERING AND LINE STRIPING | |
| . ₱Y: | PROECT NO. PR-190 |
| "FDWARD MISSEY SCALE: NI/A | DATE: |



PEVEL*O*PMENT RING AND LINE STRIPIN CH STATE PARK

AND CULTURAL RESOURCES
PLANING AND DEVELOPMENT
SPACE NUMBERING AND LI
HAMPTON BFACH STATE F

SHEET

1. PAINT ALL EXISTING PARKING SPACES, NUMBERING, CROSSWALKS, NO PARKING AREAS, ONE WAY DIRECTIONAL ARROWS, STOP LINES AND ANY OTHER PREVIOUSLY PAINTED AND THE PARALLEL PARKING SPACES ALONG THE EAST SIDE OF ROUTE 1A NORTH, OCEAN BLVD.

| | PROECT NO. PR-1904 | DATE: PATE: P. 19. 1 |
|--|-----------------------|-----------------------|
| HAMPTON BEACH PARKING SPACE NUMBERING AND LINE STRIPING | | VARD MUSSEY SCAE: N/A |





NOTES:

1. REPAINT ALL PARKING
SPACE NUMBERS,
CROSSWALKAS AND LINE
STRIPING IN THE STATE
PARK PARKING AREAS
ALONG OCEAN BLVD
ROUTE 1A NORTH FROM
THE CROSSWALKS AT
"C" STREET TO THE
NORTH BATHHOUSE.

| CE | 5 | PRAECT NO. PR-1904 |
|-------|----------|-----------------------|
| SPACE | STRIPING | |
| RKING | STA | |
| X | 4 | |





- REPAINT THE CROSSWALKS ONLY WITHING THE STATE PARKING BAYS (C-J)
 REPAINT ALL PARKING SPACES, AND NUMBERING.
 PAINT DOUBLE ONE WAY DIRECTIONAL ARROWS SIX (6) TOTAL IN EACH PARKING BAY.

| AND AND | LISE WIND CULTURAL PROPERTY OF THE PROPERTY OF | HAMPTON BEACH PARKING SPACE NUMBE LINE STRIPPING |
|---|--|---|
| | ES | APPROVED BY: |
| ID LINE STRIPPING | | |
| E PARK | THE STATE OF THE S | SCALE: |
| NATION TO THE PROPERTY OF THE | Sall Sall | LV MUSSITY N/A |



REPAINT THE CROSSWALKS ONLY WITHING THE STATE PARKING BAYS (C-J)
 REPAINT ALL PARKING SPACES, AND NUMBERING.
 PAINT DOUBLE ONE WAY DIRECTIONAL ARROWS SIX (6) TOTAL IN EACH PARKING BAY.

NUMBERING AND









NOTES:

PAINT ALL PARALLEL
 PARKING SPACES AND
 NUMBERING ALONG THE
 MEDIAN OF ROUTE 1A
 NORTH AND SOUTH
 (OCEAN BLVD.).
 REPAINT CROSSWALKS

ACH PARKING SPACE
AND LINE STRIPING
| PROJECT NO.

HAMPTON BEACH F NUMBERING AND I



ENT ENT MAN PARK

NOMIC DEVELOPMENT
ANING AND DEVELOPMENT
E NUMBERING AND LINE

PLANING AND DEVEL PARKING SPACE NUMBERIN

SHEE







NOTES:


1. PAINT THE PARALLEL PARKING SPACES AND NUMBERING BETWEEN 5TH ST. AND 6TH ST. OF ROUTE 1A NORTH OCEAN BLVD.

2. PAINT AND NUMBER THE ANGLED HEAD IN PARKING ALONG THE EAST SIDE OF ROUTE 1A NORTH OCEAN BLVD.

3. REPAINT CROSSWALKS

| LINE STRIPING | |
|---------------|------------------------|
| | PROJECT NO. PR-1904 |
| N/A | PATE: 19, 2019 |

PARKING SPACE) LINE STRIPING HAMPTON BEACH F NUMBERING AND





NOTES:

1. PAINT AND NUMBER THE
ANGLED HEAD IN
PARKING ALONG THE
EAST SIDE OF ROUTE 1A

NORTH OCEAN BLVD.


2. REPAINT CROSSWALKS.

3. REPAINT AND NUMBER THE SPACES IN THE PARKING LOT AT THE HIGH ST. TOILET BLDG. (NORTH BEACH

BATHHOUSE).

4. PAINT THE SPACES AND NUMBERING IN THE PARKING LOT ON THE NORTH EAST SIDE OF HIGH ST. AND OCEAN BLVD

| HAMPTON BEACH PARKING SPACE NUMBERING AND LINE STRIPING | PROECT NO. PROECT NO. PRE-1904 | BY: FD MISSEY SCALE: NI/A |
|--|--------------------------------|-----------------------------|
| | APPROVED BY: | 7RAWN BY: |



PEVELOPMENT
ND DEVELOPMENT
ND PEVELOPMENT
NPERING AND LINE STRIPING

STATE OF NEW HAMPSI
DEPARTMENT OF RESOURCE
ECONOMIC DEVELOPMED
PLANING AND DEVELOPMED

SHEET

C